


### Grasslands Submission Guidelines

All submissions are reviewed by the *Grasslands* Editorial Committee for suitability for publication. Written submissions include peer-reviewed research reports and non-refereed articles, such as progress reports, observations, field notes, interviews, book reviews, and opinions.

Also considered for publication are high-resolution color photographs. For each issue, the Editorial Committee votes on photos that will be featured on our full-color covers. Photo submissions should be at least 300 dpi resolution and include a caption and credited photographer's name.

Send all submissions, as email attachments, to the Editor at grasslands@cnga.org

Submission deadlines: Spring 2024: 15 Feb 2024 Summer 2024: 15 May 2024 Fall 2024: 15 Aug 2024 Winter 2025 15 Nov 2024



A field of native grass soaks up the recent rains at Hedgerow Farms on Field Day. *Photo: Jock Hamilton. (See article on page 9.)* 

The mission of the California Native Grasslands Association is to promote, preserve, and restore the diversity of California's native grasses and grassland ecosystems through education, advocacy, research, and stewardship.

### **Grasslands** Journal

Whitney Brim-DeForest, Editor Michelle Halbur, Editorial Committee Chair

For membership and other organization information, contact CNGA Administrator via **admin@cnga.org**.

Grasslands is published quarterly by CNGA. ©2024 CNGA ISSN No. 1540-6857 Layout design: Julie St. John



# In this issue

- **4** *MEET A GRASSLAND RESEARCHER*: *Michelle Halbur*
- 6 Soils CORNER: Soil Textures and the Soil Texture Triangle
- **9** CNGA's 15th Annual Field Day at Hedgerow Farms
- **13** The Effects of Fuel Load on Prescribed Fire: Implications for Seed Banks in California Annual Grasslands
- **19** Bunchgrass Circle



Morning welcome and introductions at CNGA's 15th Annual Field Day at Hedgerow Farms. Left to right: Hedgerow Farms Restoration Ecologist and CNGA Director Julia Michaels, CNGA President and Putah Creek Riparian Reserve Manager JP Marié, and Hedgerow Farms Farm Manager Jeff Quiter. *Photo: Jock Hamilton*.

# From the President's Keyboard

Dear Members, Sponsors, Supporters, and Friends,

I am writing this note a little later than usual and want to apologize for the lateness of this combined Fall/Winter edition of *Grasslands* due to technical difficulties.

Your Board of Directors is also considering publishing a future issue dedicated to artists to include a larger community. Current thoughts are to ask our readership to submit drawings, poems, photos, etc. It's a work in progress and I am excited to see the results of this group effort.

I am pleased to report that we now have a full board of directors and wish to thank you for re-electing all of our former board members and electing our new board members: Ernesto Chavez-Velasco, Brian Peterson, Scott Dunbar, and Brooke Wainwright. I am looking forward to another productive year full of events and advocacy.

#### Here are some upcoming events you don't want to miss:

- Field Day at Hedgerow Farms is in planning and is scheduled for Friday, April 5th. Spaces are limited so don't forget to register early!
- It is my great pleasure to announce that, after a long hiatus, the CNGA symposium will return in early 2025 (most likely in February) at the Hopland Research Extension Center.
- Also, don't forget to join us for the ongoing virtual presentations by our GRASS scholars.
- \* Lastly, keep an eye out for low-key (half-day) guided site visits throughout the year.

Thanks to some generous donations, CNGA is doing well, but we need more funding to fulfill our mission. Please think about CNGA during giving times. We accept checks, stock donations, and more. As a 501(c)(3) nonprofit organization, all your donations are tax-deductible.

On behalf of CNGA, I wish you a happy, healthy, and successful year.

JP Marié, Board President



P.O. Box 485, Davis, CA 95617 **cnga.org** 530.902.6009 admin@cnga.org

### **Board of Directors**

Officers Jean-Philippe "JP" Marié, President Julia Michaels, Vice President Sarah Gaffney, Secretary Jodie Sheffield, Treasurer

> At-Large Directors Chad Aakre Emily Allen Ernesto Chavez-Velasco Michelle Halbur Michele Hammond Haven Kiers Richard King Justin Luong Kendra Moseley Brian Peterson Patrick Reynolds

Alternate At-Large Directors Scott Dunbar Brooke Wainwright

### **Administrative Director**

Diana Jeffery

### **Advisory Committee**

Vic Claassen Valerie Eviner Andrew Fulks Jim Hanson Tanya Meyer Chris Rose Andrea Williams Bryan Young

# MEET A GRASSLAND RESEARCHER Michelle Halbur

Halbur is the Ecology Research Manager at Pepperwood Preserve, where she conducts research to assess how adaptive land stewardship practices impact upland terrestrial ecosystems in a changing climate.

### What is your study system?

My research is focused on Pepperwood, a 3,200-acre nature reserve and climate-ecosystem sentinel site research station in the inner

coastal Mayacamas Mountain Range, Sonoma County. The reserve is home to many different Mediterranean-climate vegetation communities including 900 acres of grasslands that are actively stewarded through cattle grazing, prescribed fire, weed control, and native grass plug plantings. Given our proximity to both coastal and inland climates, the reserve hosts a diverse suite of plant species. We also have small patches of serpentine outcrops that boast high native forb diversity and put on a vibrant wildflower show in good water years or following fire. Combine the bright forb displays with the spanning vistas of oak-covered hills and Mt. St. Helena in the background, and you have the perfect setting for an inspirational experience!

#### What are your primary research goals?

Starting in 2011 we have been monitoring long-term transects throughout our reserve to track how our grasslands are responding to our stewardship activities and climate change. We have 32 permanent transects in total with six paired transects that have been excluded from cattle grazing since 2016. After the start of our project, we experienced two major droughts and two wildfires in October 2017 and 2019, setting us up to ask questions about how natural disturbances — and their interactions — are impacting grassland communities in a managed system. We use our annual



monitoring data internally to fine-tune our conservation grazing and prescription burning in response to fine fuel accumulation rates and the needs of the ecosystem. We also use the data to

> calibrate our observations in the field, monitor for new plant invaders (and in some cases successfully remove them!), and document community changes over time — all so we can support or enhance our native grassland biodiversity. In addition to our longterm monitoring program, we are monitoring stewardship activities such as invasive plant control, fuel break recovery, and prescribed burn impacts to assess whether we have achieved our management objectives and to track ecosystem response to our stewardship.

### Who is your audience?

The work we do is mostly shared with land managers, landowners, and members of the public, primarily through on-site workshops and tours,

presentations and webinars, and in-field volunteer workdays where we highlight the importance of our native grassland communities while collecting native seed, propagating in the greenhouse, or working up a sweat doing plug plantings.

#### Who has inspired you, including your mentors?

The long meandering pathway I took through my educational and professional development has resulted in many fabulous friends, colleagues, and mentors. But particularly noteworthy is my dear



### MEET A GRASSLAND RESEARCHER Michelle Halbur continued

friend and field botany instructor, Steve Barnhart, who gave me my first scientific deep dive into the green world. My Master's advisor, Nancy Emery, openly listened to my questions about vernal pool ecology and supported my explorations with clarity and enthusiasm. In more recent years, I have been inspired by the work of Valerie Eviner, with her engaging and collaborative approach to conducting applied research on California's grasslands. And the tireless dedication of Pepperwood's Preserve Manager, Michael Gillogly, to enhance grassland health is astounding. Decades of his diligent work and tender care for our grasslands is showing itself through the abundant native diversity throughout the reserve, as well as Pepperwood's commitment to restore native grasslands as one of four primary organizational initiatives, which Michael crafted and advocated for. It takes a lot of time and effort to turn action into results and so the countless number of volunteers that have donated their free time to help us in this effort, all while smiling and enjoying the work, will forever be an inspiration for me.


How has or will your research align with the mission of CNGA "to promote, preserve, and restore the diversity of California's native grasses and grassland ecosystems through education, advocacy, research, and stewardship"?

Pepperwood's programs, and the research I am involved in, directly support all four of these actions. We have an extensive education program that connects people of all ages and backgrounds to the reserve, its natural resources including grasslands, and the importance of caretaking the land that supports us. Our management methods and research results are integrated into onsite workshops, hikes, and classes in a way that reaches many audiences and ages. We advocate the importance of native grasslands by putting it front and center with our Restoring Native Ecology Initiative committed to grassland restoration and stewardship specifically. This initiative integrates our grasslandbased research, stewardship activities, and collaborative partnerships so that we may all learn from our work and carry the torch into the community to support regional change.

#### Why do you love grasslands?

Those who know grasslands know how mysterious and often unpredictable — or surprisingly, predictable — they can be, which keeps curious folks like me entertained for decades. I humbly appreciate that grasslands don't fit well within our mapping schemes, or tendency to categorize and delineate spatial boundaries. But I also recognize that this poses a challenge when advocating for their importance and conservation priority. I often wonder how we can adequately capture their complex dynamics, diversity, and mobility. Or how we can characterize their potential, which is often sequestered as seedbank waiting for generations to emerge from their time capsule following environmental triggers like fire. How can we demonstrate these important and intricate characteristics in a way for all to understand and value? These challenges intrigue me enough that I continue revisiting the same plots year after year after year so I can better understand the language of the land and interpret the message into a story.





## SOILS CORNER Soil Textures and the Soil Texture Triangle

### by Soil Scientist, CNGA director

The Soils Corner, a new ongoing column, will cover topics related to soils and soil properties and their role in plant growth and establishment, starting with today's topic: Soil Textures and the Soil Texture Triangle.

Soil texture plays an essential role in vegetation expression, germination, and establishment — as well as how plants respond to climate and disturbances. Each unique native grassland across the state of California has different soil properties that are key to its survival. Soil textures are one of the most critical characteristics.

Soil texture is defined as the relative percent of sand, silt, and clay-sized materials in the soil. The primary difference between sand, silt, and clay is particle size. Sand particles range from 0.05 to 2.0 mm, silt particles range from 0.002 to 0.05 mm, and clay particles are less than 0.002 mm (Figure 1.)

Sand will also be loose, gritty to the touch, and visible to the naked eye. Sand particles are usually many different shapes (angular, round, flat, elongated, etc.), which create a soil matrix with more pore spaces between particles that allow for greater amounts of water infiltration into the soil profile, evaporation, evapotranspiration, and biological activity. Silt particles are smooth, dust-like particles that are easily transported by wind, water, and ice. When dry, the particles feel almost like wheat flour and when wet, they feel slippery and smooth. Soils high in silt will be very fertile, but easily displaced and impacted by natural and human disturbances. Clay particles are very small, fine-grained particles that consist of microscopic particles of chemical compositions from rocks. Clay particles are usually flatter particles that are often sticky when wet, readily bond to other textural particles, and can hold a significant amount of water when compared to the other particles. Clay soils will expand when wet and shrink down when not holding onto water, and depending on the source of clay particles, they can vary in how much they are bonded and sticky. Therefore, depending on the mixture of sand, silt, and clay particles, the soil texture will vary in its ability to provide a proper growth medium for vegetation. While understanding soil texture and the texture triangle is useful, focusing on the soil textures within the top 8–10 inches will be most helpful for most grasslands and will provide critical information for management decisionmaking.

The USDA classifies soil types according to a soil texture triangle chart that names various combinations of clay, sand, and silt. The Soil Triangle is a commonly used visual representation of the possible soil type combinations based on soil particle size (Figure 2).

The numbers along each side of the triangle are arranged symmetrically around the perimeter. On the left the numbers correspond to the percentage of clay, and on the right the numbers correspond to the percentage of silt. At the bottom of the triangle chart are the percentages of sand. To classify a soil sample, you find the intersection of the three lines that correspond to the three proportions you have determined through either field or lab testing. Using the chart, all of the percentages will add up to 100%. For example, to classify a soil sample that is 30% clay, 15% silt, and 55% sand, you will first, locate 30% on the clay axis, and draw a line horizontally from left to right. Next, locate 15% on the silt axis, and draw a line *continued next page* 

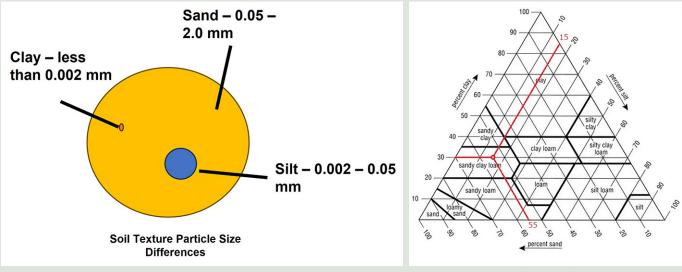


Figure 1. Soil texture particle size differences.

Figure 2. Texture Triangle example.

### SOILS CORNER Soil Textures and the Soil Texture Triangle continued

going down diagonally to the left. Finally, locate 55% on the sand axis, and draw a line going up diagonally to the left. The intersection is in a region called Sandy Clay Loam. The USDA also provides an interactive worksheet to calculate soil texture on the triangle. Visit https://www.nrcs.usda.gov/ resources/education-and-teaching-materials/soil-texturecalculator and enter the information according to the instructions.

Many times, vegetation for land management is most impacted by the top eight inches of soil, called the surface horizon. Surface textures will matter most critically for seedlings and establishment success, and potentially for invasive pest management. Therefore field soil samples within the top eight inches may be necessary to properly prescribe land management decisions. Textures will affect pore spaces, bulk densities, etc. which will matter for water infiltration, root penetration, water availability, and nutrient availability for germination and establishment requirements.

For example, a loamy sand (70 to 90% sand particles) surface horizon will not have much soil structure (particles are loose and do not hold together well, if at all), and will have rapid infiltration rates that limit plant-available water in summer. Evapotranspiration rates will be high — especially in the hotter climates (losing water from the profile back into the atmosphere easily) because they are unable to hold onto the water; and because the source materials for sand are low in chemicals needed for plant growth, they will be low fertility and have very low organic matter and microbial communities. This type of surface soil will impact plant germination and establishment, which requires specific soil water availability long enough to support the germination and establishment process. Soil temperatures in a surface horizon that are loose, coarse textures will be higher and less mediated, being more in line with the air temperatures that may not be consistent enough for many species. Indian ricegrass is a good example of a species that does well in sandy soils - however, in order to succeed, it requires seeding at a deeper depth than many other grass species in order to provide more consistent soil temperatures for germination and establishment (Young et. al, 1994). In comparison, silty clay loams have good water-holding capacity due to the reduced pore sizes from the smaller, more similarly shaped, particles in the horizon to retain water and limit evapotranspiration. They will also provide greater plant-available nutrients and organic matter source material based on the rock types that source silt and clay particles, and slower infiltration rates keeping available water longer into the growing season. More water availability in the surface horizon opens the site for many species that have more specific growing requirements and may provide an environment unsuitable for a plant species that prefers drier

soils for growth and more pore spaces for root establishment.

In general, these different types of soil textures will respond differently to disturbance as well. During a rainstorm, sandy surface textures typically allow more rapid infiltration than clayey textures, but lose the water more rapidly, become very dry, and limit plant-available water late into the growing season. However, clayey surface soils can hold water late into the growing season but can become very muddy and sticky, easily displaced by foot or tire traffic; and then when dry, they can become hard and repel water, and their size and shape make them susceptible to wind and water erosion. Surface coarse fragments can also play a role by reducing infiltration capacity, but can also limit water loss due to evaporation. For example, a gravelly loam has a slower maximum infiltration rate than a non-gravelly loam, but the gravelly loam would typically experience a lower rate of evaporative water loss.

Having a foundational understanding of soil particles and soil textures provides key information for land management by understanding an essential property for plant establishment, growth, and maintenance, as well as how they may respond to disturbance and climate fluctuations. In the next Soils Corner, we will discuss more about understanding the different types of soil map units used for USDA soil mapping design — consociations, associations, and complexes — what do these mean about how you interpret these reports and use the data?



#### **References Cited**

Duniway, M. et al. 2010. "Soil processes and properties that distinguish ecological sites and states". *Rangelands* 32: 9–15.

Eppes, M-C. and B.G. Johnson. 2022. "Weathering and Soils Processes". *In:* J.F. Schroder, (ed.). *Treatise on Geomorphology (2<sup>nd</sup> Edition)*.

Had2Know. "How to Use the Soil Texture Triangle." https://www.had2know.org/garden/classify-soil-texture-trianglechart.html. Copyright © Had2Know 2010–2024.

Jenny, H.J. 1941. Factors of Soil Formation. McGraw-Hill, New York.

Onwuka, B. 2016. "Effects of soil temperature on some soil properties and plant growth". *Journal of Agricultural Science and Technology*, 6(3): 89–93.

Scott, N., et al. 1996. "Soil textural control on decomposition and soil organic matter dynamics". *Soil Science Society of America*, 60(4): 1102-1109.

Wysocki, D. et al. 2011. "Geomorphology of soil landscapes". *In*: P.M. Huang, Y. Li, and M.E. Sumner, (eds.). *Handbook of Soil Science: Properties and Processes (2nd edition)*. Chemical Rubber Company Press, Boca Raton, Florida. p. 29.1–29.26.

Young, J.A., et al. 1994. "Seeding Indian ricegrass in an arid environment in the Great Basin". *Journal of Rangeland Management*, 47: 2–7. CNGA's 16<sup>th</sup> Annual Field Day at Hedgerow Farms Grasslands Where You Least Expect Them April 5, 2024



YOUR GO-TO PARTNER FOR WHOLESALE EROSION CONTROL & RESTORATION PRODUCTS

California Native Wholesale Distribution • Grasses • Wildflowers • Forbs

Enhancement Products • Seed & Soil Addatives • AM-120 Mycorrhizal Inoculant • BioSol 7-2-1 Mix

Services • Site Specific Seed Collection • Custom Grows & Mixes • Project Consultation


(925) 373-4417 • info@pcseed.com • www.pcseed.com 1925 N. McArthur Drive, Tracy, CA 95376

California Native Sod™

LEADING THE INDUSTRY IN RESTORING CALIFORNIA'S NATURAL RESOURCES

### 50% Water Savings Low Maintenance Less Inputs

Native Mow Free<sup>™</sup> • Native Bentgrass<sup>™</sup> Delta Grasslands Mix<sup>™</sup> Native Preservation<sup>™</sup> • Biofiltration Sod<sup>™</sup>



Call us at 800.637.8873 for more Information • deltabluegrass.com • 📑 🖸

Save the Date



### JONIL. JANECKI & ASSOCIATES Landscape Architect 515 Swift Street, Santa Cruz www.ilia.com (831) 423-6040





CNGA Directors and staff, left to right: Chad Aakre (Conservation Chair), Sarah Gaffney (Secretary), JP Marié (President), Julia Michaels (Director), Jodie Sheffield (Treasurer), Justin Luong (Director), and Diana Jeffery (Administrative Director).

# **CNGA's 15th Annual Field Day at Hedgerow Farms:** *Community supporting grasslands, grasslands supporting community*

by Jodie Sheffield, Sod & Seed Specialist, Delta Bluegrass Co., CNGA Treasurer, and Diana Jeffery, CNGA Administrative Director. All photos by Jock Hamilton, unless otherwise specified.

CNGA's 15th Annual Field Day at Hedgerow Farms on March 31, 2023, was an absolute delight for anyone passionate about conservation, restoration, and the beauty of our native grassland ecosystem heritage. The theme "Community Supporting Grasslands, Grasslands Supporting Community" was beautifully reflected in the presentations and activities, which focused on raising awareness about the importance of preserving grasslands and emphasizing how these ecosystems play a pivotal role in supporting the wellbeing of wildlife and the community. Participants were genuinely impressed by the thoughtful organization, engaging activities, and wealth of knowledge shared by experts and enthusiasts alike.

Nestled in the heart of California's countryside, Hedgerow Farms provided the perfect setting for a celebration of the state's diverse and vital native grasslands. From the moment participants stepped onto the grounds, they were greeted by vibrant green hills and verdant fields of colorful native grasses and forbs. The farm's commitment to preserving and promoting California's precious native grasslands and indigenous flora was evident in every aspect of the event. Over 18 environmental and farm specialists spoke on various topics including the challenges faced by grassland ecosystems and the innovative strategies employed to conserve and restore them. After a welcome and overview of the day — presented by CNGA President JP Marié and Hedgerow Farms Restoration Ecologist/Designer Julia Michaels — the day kicked off with an inspiring presentation by Dr. Valerie Eviner (Professor, UC Davis Department of Plant Sciences), whose passion for native grasslands and their significance was both contagious and enlightening. She set the tone for the day, emphasizing the importance of preserving California's native grasslands as a crucial step toward mitigating climate change and fostering biodiversity.

Speakers on stage throughout the day included Rachael Long (Retired UC Cooperative Extension Farm Advisor), Justin Luong (Assistant Professor, Cal Poly Humboldt Forestry, Fire, and Rangeland Department), Jeanne Wirka (Ecologist, Center for Land-Based Learning), and Jessica Kay Cruz (Senior Pollinator Conservation Specialist, Xerces Society).

### Community supporting grasslands, grasslands supporting community

continued



and the tours were excellent!" — *Field Day Attendee* 





From top: Soil Scientist Vic Claassen gives the dirt on soils. A walking tour group stops to learn about soils with Claassen after crossing one of the straw bale bridges provided by Hedgerow Farms staff as "mud protection." *Photo by Diana Jeffery.* Julia Zuckerman, Delta Bluegrass Co., delights in handson participation at the California Hawking Club's exhibit.

Everyone participated in ongoing hay rides, walking tours, seed barn tours, and exhibits. Each activity was carefully curated by the Field Day Team to educate and inspire. Vic Claassen (UC Davis Department of Land, Air &

Water Resources), Sarah Gaffney (Restoration Science Manager, River Partners), and Tanya Meyer (Senior Program Manager, Yolo County RCD) gave instructive talks at key stops along the walking tour. JP Marié (Manager, UC Davis Putah Creek Riparian Reserve), Chris Rose (Executive Director, Solano RCD),

"You did a great job rolling with the impacts of weather. Thank you for throwing down straw, shells, and gravel for us." — Field Day Attendee

Bryan Young (Natural Resource Supervisor, Sacramento Regional County Sanitation District), and Jeff Quiter (Farm Manager, Hedgerow Farms) provided insightful information as they led the participants on hayride tours

"I learned so much, I don't know where to start. It widened my thinking about resource management, and the resources available to incorporate this into my work. Wonderful program. Appreciate all the work you put into it, and your dedication to this vital work. Inspiring!"

— Field Day Attendee

along the hedgerows and past seed production fields.

Hedgerow Farms personnel, Joshua Scoggin (Associate Ecologist), Alejandro Ramirez (Wildland Collections), and Manolo Sanchez (Wildland Collections), led tour groups, gave demonstrations, and answered questions on seed processing in the yard and seed cleaning barn.

With over 180 people in attendance, Field Day at Hedgerow Farms was a resounding success. The theme's emphasis on community support brought people together — conservationists, restoration practitioners, naturalists, botanists, resource managers, horticulturalists, agency representatives, farmers, ranchers,

homeowners, seed producers, scientists, consultants, students, and native plant enthusiasts — all united by their dedication to conserving grasslands and a deep appreciation for the complex role grasslands play in maintaining the delicate balance of our environment.

The community theme was evident; it was heartening to witness the collective dedication of the attendees, Hedgerow Farms staff, the presenters, the many exhibitors, and sponsors to preserving California's unique ecological heritage,

We are especially grateful to Hedgerow Farms and their staff for their incredible generosity

and effort in hosting this event, including setting up morning firepits to warm our hands, and creating straw bale bridges, and shell and gravel pathways to guide us through recently rain-soaked fields.

continued next page

"I was very

impressed with

how many young

people were

interested and

attended." -

Field Day Attendee



Fields of wildflowers including lacy phacelia (*Phacelia tanacetifolia*) greet event-goers at Hedgerow Farms.

# Community supporting grasslands, grasslands supporting community

continued

Many people, including those mentioned above, were integral in planning this event. We want to acknowledge the Field Day Team for their outstanding work in once again planning and executing Field Day. Their dedication, creativity, and attention to detail were evident in every aspect of the event, making it a resounding success. From the exciting activities to the seamless organization, their efforts truly made the day special for everyone involved.





From left: Joshua Scoggin, Hedgerow Farms Associate Ecologist, demonstrates equipment in the seed barn. All aboard for one of the hayride tours of the farm and surroundings!

# The Summer-Dry Project

Adding Functionality to the WUCOLS Database

Gardens matter. Every small act we do adds resiliency



### www.summer-dry.com

Sierra meadow with Deschampsia cespitosa and Castilleja miniata

Hydroseed Hydromulch

Hydrostraw

Straw Blowing BMP Installation

> Wattles Silt Fencing

Safety Fencing

**Dust Control** 

Water Trucks Street Sweeping



Biological Solutions for Landowners, Businesses & Municipalities

A woman veteran-owned biological consulting firm with a focus on providing expert biological resource & land management services at a local-scale

Sol Ecology, Inc. Petaluma, CA (707) 241-7718 www.solecology.com

Friends of Edgewood

FAMILY OPERATE

RASSROO

(866) 615-0520

www.grassrootserosion.com

estimating@grassrootserosion.com

**EROSION CONTROL INC** 



A Design-Grow-Build Ecological Landscape Firm Enriching habitats since 1992 Santa Cruz, California (831) 459-0656 info@ecologicalconcerns.com



SEEDS FOR EROSION CONTROL, REVEGETATION & LANDSCAPE PROJECTS PROMPT CUSTOMER SERVICE

EXTENSIVE INVENTORY OF HIGH QUALITY SEEDS CALIFORNIA NATIVE GRASSES, SHRUBS & WILDFLOWERS

CUSTOM SEED DESIGNS AND MIXES SITE SPECIFIC SEED COLLECTION & INCREASE EROSION CONTROL SOLUTIONS & PRODUCTS MYCORRHIZA, HUMATES & ORGANIC FERTILIZERS

CALIFORNIA NATIVE SOD VARIETALS

CARPINTERIA, CA. T: 805.684.0436 F: 805.684.2798 INFO@SSSEEDS.COM WWW.SSSEEDS.COM





Figure 1. Photo taken three days after burns were implemented. Photo shows the surface of a plot where litter has been charred and consumed; however, several seeds of wild oat (*Avena fatua*) on the soil surface remain undamaged.

# The Effects of Fuel Load on Prescribed Fire: Implications for Seed Banks in California Annual Grasslands by Robert Fitch<sup>1</sup>, Matthew Shapero<sup>2</sup>, Marc Mayes<sup>3</sup>, Kaili Brande<sup>4</sup>, and Frank W. Davis<sup>4</sup>

### Abstract

Prescribed burning is a widely used management tool for promoting native species, reducing non-native species, enhancing forage, and reducing fuel loads in grassland ecosystems. Understanding the relationship between fuel load and fire behavior is crucial for achieving desired management outcomes. This study aimed to investigate how fuel load affects prescribed fire behavior and its subsequent impact on seed bank density in a California annual grassland. The research questions addressed in this study were: Q1: *How reliable is fuel load in predicting prescribed fire behavior?* Q2: *How does residence time affect soil surface temperature?* Q3: *Does surface temperature impact seed bank density?* 

We demonstrated that fuel load was predictive of fire behavior under mild weather conditions and residence time could be used to predict the maximum temperature at the soil surface. The prescribed fire in this study did not correlate to changes in the seed bank density, likely due to short residence times. Practitioners wanting to use prescribed burns to control annual grasses should focus on increasing residence time and timing burns appropriately for when target species will be most susceptible. Land managers can use these results to plan prescribed burns in annual grasslands.

#### **Key Words**

prescribed fire, fuel load, seed bank density, non-native species, annual grasslands

#### Introduction

Wildfire is an important ecosystem process in grasslands; therefore, land managers use prescribed burning as a management tool to promote native species, reduce non-native species, enhance forage, and reduce fuel loads (DiTomaso et al. 2006; Stromberg, Corbin, and Antonio 2007). The body of wildfire research has developed numerous robust fire models for predicting fire behavior for example; fuel load (biomass per unit area) is positively correlated with fire line intensity (energy output of flames) and rate of spread (how fast the fire moves) in herbaceous fuel beds when using standard surface spread models (Jolly 2007). Both fire intensity and spread rate are important considerations when planning burns. Studying how fuel load changes these parameters in the field in a prescribed fire context is an important first step toward linking fire behavior to ecological impacts and achieving management goals.

Common burn objectives include reducing the seed bank of nonnative plants and promoting native plant species. However, prescribed burning has not always resulted in effectively reducing target non-

<sup>&</sup>lt;sup>1</sup>Department of Ecology, Evolution and Marine Biology, University of California, Santa Barbara, CA, USA. <sup>2</sup>University of California Cooperative Extension, Ventura and Santa Barbara Counties, CA, USA. <sup>3</sup>Earth Research Institute, University of California, Santa Barbara, CA, USA. <sup>4</sup>Bren School of Environmental Science and Management, University of California, Santa Barbara, CA, USA

native weed cover, and often the establishment of native plants is transient, only lasting two or three years before reverting back to preburned conditions (Melgoza, Nowak, and Tausch 1990; Brooks 2002; DiTomaso et al. 2006).

Species targeted for weed control include undesirable, invasive annual grasses; barbed goat grass (Aegilops triuncialis) (DiTomaso et al. 2001), Medusa head (Elymus caput-medusae) (Berleman et al. 2016), and downy brome (Bromus tectorum) (Kessler et al. 2015). In California annual grasslands, grasses often produce copious amounts of thatch which can collect their seed rain so that large portions of their seed banks are contained within the thatch layer and/or at the soil surface (Heady 1956; J. W. Bartolome 1976; Young et al. 1981). Annual grasses are adapted to low-intensity, frequent fires, and recover quickly after prescribed burns (Melgoza, Nowak, and Tausch 1990; D'Antonio and Vitousek 1992; Brooks et al. 2004; Diamond, Call, and Devoe 2012). Thus, low-temperature fires could actually enhance the germination of annual grasses. The length of time for the fire front to pass from one point to another is the residence time where fires with a longer residence time expose the soil to prolonged heating (Rothermel and Deeming 1980; Odion and Davis 2000). In order to kill seeds or plants, the prescribed fire must reach a hot enough temperature and burn long enough to expose plants or seeds to elevated temperatures (Sweet, Kyser, and DiTomaso 2008), resulting in a "kill-off." Killing the plants before their seeds become viable or killing the seeds on the landscape reduces their seed bank density (DiTomaso et al. 2006). However, very hot grassland fires can also kill desirable perennial bunch grasses (Schellenberg et al. 2020) and can cause negative ecological effects such as making the soil hydrophobic, reducing next year's forage, reducing soil organic matter, and volatilizing soil nutrients (DiTomaso et al. 2006). The amount of energy released onto the landscape per unit area greatly influences these ecological processes through soil heating (DeBano, Neary, and Ffolliott 1998; Neary et al. 1999; Odion and Davis 2000). Therefore, the temperature the soil surface reaches during a prescribed burn may be an important factor in determining the effectiveness of reducing the seed bank of annual grasslands.

Seed banks are important drivers of community assembly postdisturbance and are considered reservoirs of biodiversity (Thompson 2000; Gioria et al. 2021). Many studies analyze changes in plant cover and biomass pre- and post-fire, and while certainly linked to the number of individual plants, changes in the seed bank density (number of individuals) can provide key insights. For example, propagule supply is critical for determining the invasibility and regeneration of plant communities in California, and so, the seed bank represents a significant factor in determining the amount of available propagules, especially in annual plant-dominated systems (D'Antonio et al. 2001; Thomsen et al. 2006).

Previous grassland prescribed fire studies focused on examining the effect of burn season (fall or spring or summer) where the amount of aboveground biomass varies due to plant phenology, and could potentially alter fire behavior (Menke 1992; Meyer and Schiffman

1999; DiTomaso et al. 2001). However, few studies have examined the effects of prescribed fire on changes in seed bank density in California (Brooks 1999; Meyer and Schiffman 1999; Dyer 2002). Thus, our goal was to study how fuel load changes prescribed fire behavior and to understand the resulting changes in the seed bank density of a California annual grassland.

We ask three questions: Q1: How reliable is fuel load at predicting prescribed fire behavior? Q2: How does residence time affect soil surface temperature? Q3: If residence time affects surface fire temperature, does this result in changes to the seed bank density? We predict, H1: Fuel load will be positively related to rate of spread and flame height, H2: Residence time will be positively related to soil surface temperature, and H3: Increasing surface temperature will be negatively correlated with seed bank density.

### Methods

We took advantage of a planned burn studying the effects of prescribed fire and grazing in annual grassland at the UC Sedgwick Reserve, Santa Ynez, CA (Mayes et al. in prep). The study location (34.701739, -120.036030) has a Mediterranean climate with cool wet winters and hot dry summers. The area is partly on Salinas (Pachic Haploxeroll) and Shedd (Typic Xerorthent) soils. The vegetation community at the study site is comprised predominantly of wild oats (Avena barbata and A. fatua) with non-native forbs including short pod mustard (Hirschfeldia incana), filaree (Erodium spp.), and prickly lettuce (Lactuca serriola). Though native plants are present, they account for much less cover and include purple needlegrass (Stipa pulchra), saw toothed goldenbush (Hazardia squarrosa), and doveweed (Croton setiger). The study location was previously tilled and grazed as part of cattle ranching and farming in the 1900s. The site was selected as being a representative California annual grass rangeland, a large open area for conducting burning operations, for the relatively flat ground (8.4±0.33% average slope across the entire study location, mean±sd), and the nearby access road.

In September 2020, 12 vegetation strips, each 10m x 30m, were established on similar topographic and slope positions. To create different fuel loads, strips were treated with one of four fuel modification treatments by mowing with a tractor set to different blade heights, with one treatment being unmowed and undisturbed. Treatment fuel loads were then mapped using a high-resolution (10 cm) remote sensing approach (Mayes et al. 2023) calibrated to in-situ grass clip-plot measurements (Bartolome, Frost, and McDougald 2006). The average fuel loads  $\pm$  standard deviation post-mowing were: undisturbed plots-1992±43 lbs/acre, followed by 1425±87 lbs/acre, 1200±152 lbs/acre, and 1148±85 lbs/acre. Five 1m x 0.5m plots were established within each strip. To measure surface fire temperature, one metal tag was nailed to the soil surface in the center of each plot underneath the thatch. Each tag was painted with a series of paint strips (Tempilag <sup>®</sup>) that melt at different temperature thresholds (Brooks 2002). Temperature thresholds were: 107, 149, 177, 246, 316, continued next page

343°C. After the burn, the metal tags were inspected to determine which paints melted in order to estimate the maximum temperature at the soil surface. To measure rate of spread, steel t-posts were placed at 10m intervals alongside treatment strips as distance markers, and during the burn, researchers used stopwatches to determine the timing of the advancing flame front from one post to the next (Rothermel and Deeming 1980). Flame height was measured by taking photographs of flames at each t-post and then inspecting photos (Rothermel and Deeming 1980). We measured residence time as t<sub>r</sub> = D R<sup>-1</sup> min, where D is flame height (m) and R is rate of spread (m/min) (Rothermel and Deeming 1980). Residence time, flame height, and rate of spread were then averaged across their respective intervals at the strip level, n=3 per fuel modification treatment. Soil surface temperature was measured at the plot level, n=15 per fuel modification treatment.

In order to measure seed bank density, three 5cm x 10cm soil cores were taken directly adjacent to the plot; this was done in order to not disturb the fuel structure and to ensure fire behavior was not altered within the plot. The samples were combined into a single composite sample per plot, n=15 per fuel modification treatment level.

On October 21, 2020, a series of separate fires were started at one end of each strip using drip torches and were allowed to run through the strip. The burning operation started at approximately 1000 and ended at 1500. During the burn, weather conditions were monitored using handheld Kestrel© anemometers and the average conditions were:

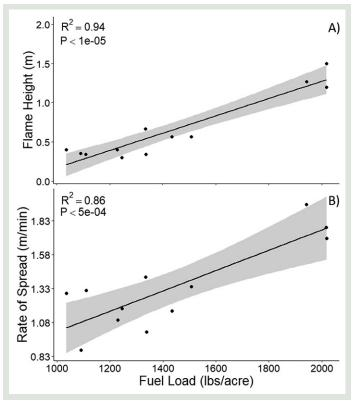


Figure 2. Linear regressions for flame height A) and rate of spread B) by fuel load. Grey shaded regions are 95% confidence intervals.

74.2°C, 51.9% relative humidity, 0.739mph wind speed, and 4.77mph wind gusts. Fires were started as heading fires meaning the fire spreads in the same direction as the prevailing wind, in order to more accurately simulate wildfire conditions.

Post-burn seed bank samples were taken following the same protocol. Seed bank samples were grown at the UCSB greenhouses and were sown onto 1ft x 1ft x 1in garden trays over a bed of potting soil and allowed to germinate for three months. All annual grass seedlings were combined together as "annual grass" and forbs were identified to species when possible. Germinants were counted and culled bi-weekly. Thus, seed bank density represents the number of living seeds per plot area before and after the burn. In order to understand the effect of the prescribed burn on seed bank density, we calculated the change in seed bank density as delta (post burn - pre burn = delta), where negative numbers indicate a decrease in seed bank density (seeds were killed) and positive numbers indicate an increase in seed bank density (germination was stimulated). To analyze our data, we used simple linear regression models with block included as a fixed factor to control for variability in replicating mowing across the experiment. To answer: Q1: How reliable is fuel load at predicting prescribed fire behavior, we analyzed the relationship between fuel load and flame height and rate of spread. Q2: How does residence time affect the soil surface temperature, we regressed soil temperature by residence time. Q3: How does surface temperature affect seed bank density, we regressed delta by soil temperature.

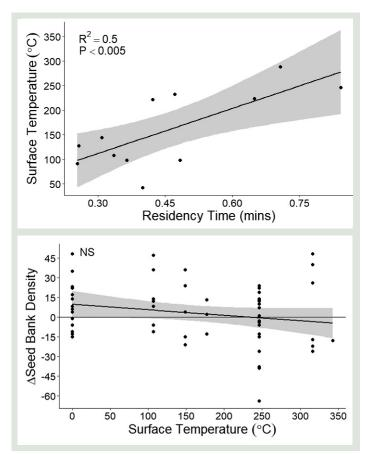
#### Results

The primary species that germinated in trays were overwhelmingly non-native annual grasses (87% total germination) followed by several forb species in low quantities (combined 12% total germination) e.g., shortpod mustard (Hirschfeldia incana) and Centaurea species. Few native species germinated across the entire experiment (<1%); and therefore, were removed from the analysis in order to present data for only non-native annual grasses and forbs combined. Q1: Fuel load was a strong predictor of both flame height ( $F_{3,8} = 57.43, P < 0.00001$ ,  $R^2 = 0.94$ , Figure 2A) and rate of spread ( $F_{3,8} = 24.43$ , P < 0.0005,  $R^2 = 0.86$ , Figure 2B). Q2: There was a significant positive relationship between residence time and surface temperature ( $F_{3,8} = 4.64$ , P < 0.005,  $R^2 = 0.50$ , Figure 3). Q3: There was no significant relationship between surface temperature and changes in the seed bank density ( $F_{3,54} = 2.59$ , P = 0.15, Figure 4). To test if residence time affected seed bank density we also used a simple linear regression; however, there was no significant relationship ( $F_{3,54} = 3.73, P = 0.24$ ).

#### Discussion

Q1- How reliable is fuel load at predicting prescribed fire behavior? As predicted, fuel load was predictive of flame height and rate of spread in prescribed fire. More fuel on the landscape per area can increase fuel continuity which is an important property for carrying fire in grassland ecosystems that can be patchy due to disturbances from gophers or grazers creating gaps in the fuel bed (Brooks et al. *continued next page* 

2004; Jackson and Bartolome 2007; Jolly 2007). Based on our treatment methodology, different fuel loads were created via mowing at different blade heights; thus, part of the strong relationship we observed was being driven by the actual height of the vegetation. We cannot disentangle the effect of fuel mass per area in our treatments from the height of the fuel bed; however, both are expected to be positively correlated (shorter vegetation has less mass). Therefore, fuel load here captured the effect of biomass and height of the fuel bed. These field-based results support a statewide effort that found reducing fuel load using grazing also reduced flame height when using surface spread models (Ratcliff et al. 2022). The next step in studying prescribed fire should empirically compare modeled fire behavior (flame height and rate of spread) with results like this field study in order to determine how accurate or inaccurate models developed for wildfire are at predicting prescribed fire behavior. Our results suggest that fuel load is predictive of flame height and rate of spread for prescribed fires taking place in relatively mild weather conditions in the late fall for fine herbaceous fuels primarily consisting of annual grasses. However, fire behavior is also driven by weather, topography, fuel type, and fuel moisture content. Topography interacts with weather to influence wildfire spread by driving wind flow patterns,



From top: Figure 3. Linear regression for soil surface temperature by flame residence time. Grey shaded regions are 95% confidence intervals. Figure 4. Linear regression for the change in seed bank density by surface temperature. Grey shaded regions are 95% confidence intervals.

providing physical barriers, and influencing convective heating during the fire (Povak, Hessburg, and Salter 2018). The relative abundance of fuel types (fine herbaceous or coarse woody) and their arrangement determines the fuel bed's capacity to carry fire and influences flame height (Westerling et al. 2003; Gedalof, Peterson, and Mantua 2005). Fuel moisture (water content inside living and dead plant tissue) is driven by weather and plant physiology (Jolly and Johnson 2018) where larger fuels require longer dry periods than fine fuels before they become flammable (Gedalof 2011). We did not manipulate these factors in this study but they are nonetheless essential elements to consider when applying this work to other contexts that may vary in topography, fuel structure, or occur under different weather conditions.

Q2- How does residence time affect soil surface temperature? As predicted, residence time was positively correlated with maximum temperature experienced at the soil surface. We acknowledge that temperature is not a perfect representation of energy output, and measuring temperature at the soil surface does not measure soil heating (penetration of heat into the soil). However, soil organic matter at the soil surface can be rapidly consumed and nutrients within the top 1-2 cm of the soil could be volatilized away as a gas from the soil or made more readily available for plant uptake. All these factors have important ecological consequences and are temperaturedependent reactions (DeBano, Neary, and Ffolliott 1998; Neary et al. 1999). Understanding the temperature the soil reaches during a prescribed burn can at least be linked to other ecosystem processes, as studying actual soil heat penetration requires more technical knowledge and expensive equipment (Odion and Davis 2000). Therefore, practitioners could use residence time to predict how hot the soil could potentially reach during a burn and then determine if any resources would be at risk.

Q3- How does surface temperature affect seed bank density? Despite the effect of residence time on soil temperature, surface temperature was not related to changes in seed bank density. The near absence of native species in the seed bank is most likely due to their actual lack of abundance across the landscape. The study location has a history of disturbance, and combined with the dominance of non-native annual grasses, native species have been largely replaced and no longer exist within the seed bank. These results support the body of literature that native species are severely propagule-limited in California annual grasslands with histories of disturbance (Turnbull, Crawley, and Rees 2000; Nolan, Dewees, and Ma Lucero 2021). There are three possible explanations for the weak response of non-native species observed in the seed bank: 1) The fire did not reach lethal temperatures; 2) Flame residence time was too short in order to adequately expose seeds to elevated temperatures; and/or 3) Since the burn was conducted in fall, annual grass seeds dispersed onto the ground where they are potentially protected from heat. The prescribed fire did produce temperatures (150-200°C for annual grasses) hot enough to kill seeds (Daubenmire 1968; Sweet, Kyser, and DiTomaso 2008) of the majority

of the species present at our site (Figure 3). Fine herbaceous fuels ignite quickly, combust rapidly, and sustain less heat than woody fuels. Photos taken of plots after the burn indicated that patches of thick thatch, though completely burned above, had unburned pieces at the soil level (Figure 1). Thus, the fire spread across the surface of the thatch where fuel particles were fully consumed before igniting deeper layers. Therefore, heat was not sustained despite reaching a lethal magnitude of temperature at the soil surface. Thus, the flame residence time was likely too short to kill these annual grasses. Lastly, these fires burned as heading fires (with the wind direction to increase spread) in the fall after grass seeds dispersed, which would be atypical for prescribed fire for invasive species control. If the prescribed burn was conducted in Spring when seeds were still attached to the culms (vertically suspended), and conducted as a backfire (burning against the wind which increases residence time), then seeds would have been openly exposed to the flames for longer without the insulating effect of a thick thatch layer (Kyser et al. 2008; Berleman et al. 2016). These results support timing burns with plant phenology while seeds are high in moisture content and on the culms before being dispersed on the ground where they could find refuge from the heat of the fire (Meyer and Schiffman 1999; Kyser et al. 2008). We observed a large amount of variation in the change of seed bank density related to surface temperature where the hottest temperatures had both increases and decreases in the seed bank (Figure 4). A likely explanation is finescale heterogeneity of fuel where the metal tags might have been exposed to flames but seeds at the sampling location of the cores were not, which could explain why we did not find clear patterns. However, non-native annual grasses are adapted to low-intensity, frequent fires; therefore, this prescribed fire could be considered comparable to natural conditions where we would then not expect to see grasses killed (D'Antonio and Vitousek 1992; Keeley and Brennan 2012). Thus, this work supports the grass-fire-cycle as a stable ecosystem under mild fire conditions (D'Antonio and Vitousek 1992).

#### Conclusions

Our study offers insights for prescribed burning in California annual grasslands. We demonstrated that fuel load was predictive of fire behavior under mild weather conditions as expected, and that land managers can use these data to help plan prescribed burns in annual grasslands. Residence time could be used to predict the maximum temperature at the soil surface so managers can weigh risks of very hot temperatures with their management objectives. The prescribed fire in this study was able to generate lethal temperatures on the soil surface. However, the seed bank density did not change, likely due to the short residence time of the flames as well as the late-season timing of the burn where grass seeds had already dispersed. Practitioners wanting to use prescribed burns to control annual grasses should focus on increasing residence time of the fire through using back burns or adding woody fuel, as well as timing burns appropriately for when target species will be most susceptible (Berleman et al. 2016; DiTomaso et al. 2006; Bender 2018). The prescribed fire in fall under relatively mild weather conditions did not impact the germination of

annual grasses which is critical for forage production, an important consideration for ranchers wanting to control fuel build-up while maintaining productive lands (Stechman 1983).

#### Acknowledgments

We thank the University of California Davis Russell L. Rustici Rangeland & Cattle Research Endowment for funding this work. The California Native Grassland Association provided a student scholarship to Robert Fitch. We thank an anonymous donor who provided funds for graduate student researchers. We also thank the Sedgwick Natural Reserve, La Kretz Research Center, and the Santa Barbara County Fire Department for their support in implementing the project and conducting the prescribed fire. We also thank two anonymous reviewers whose comments and suggestions greatly improved the quality of this manuscript.

#### **References Cited**



Bartolome, J., W. Frost, and N. McDougald. 2006. *Guidelines for Residual Dry Matter (RDM) Management*. eScholarship, University of California.

Bartolome, J.W. 1976. *Germination and Establishment of Plants in California Annual Grassland*. University of California, Berkeley.

Bender, J. 2018. "Managing invasive plants with fire." https://www.ccber.ucsb.edu/news-events/managing-invasive-plants-fire.

Berleman, S.A., K.N. Suding, D.L. Fry, J.W. Bartolome, and S.L. Stephens. 2016. "Prescribed fire effects on population dynamics of an annual grassland." *Rangeland Ecology & Management* 69 (6): 423–29. https://doi.org/10.1016/j.rama.2016.07.006.

Brooks, M.L. 1999. "Alien annual grasses and rire in the Mojave Desert." *Madroño* 46(1): 13–19.

Brooks, M.L. 2002. "Peak fire temperatures and effects on annual plants in the Mojave desert." *Ecological Applications* 12(4): 1088–1102. https://doi.org/10.1890/1051-0761(2002)012[1088:PFTAEO] 2.0.CO;2.

Brooks, M.L., C.M. D'Antonio, D.M. Richardson, J.B. Grace, J.E. Keeley, J.M. DiTomaso, R.J. Hobbs, M. Pellant, and D. Pyke. 2004. "Effects of invasive alien plants on fire regimes." *BioScience* 54(7): 677. https://doi.org/10.1641/0006-3568(2004)054[0677:EOIAPO]2.0.CO;2.

D'Antonio, C., J. Levine, and M. Thomsen. 2001. "Ecosystem resistance to invasion and the role of propagule supply: A California perspective." *Journal of Mediterranean Ecology* 2: 233–45.

D'Antonio, C., and P.M. Vitousek. 1992. "Biological invasions by exotic grasses, the grass/fire cycle, and global change." *Annual Review of Ecology & Systematics* 23: 63–87.

Daubenmire, R. 1968. "Ecology of fire in grasslands." In *Advances in Ecological Research*, 5:209–66. Elsevier. https://doi.org/10.1016/S0065-2504(08)60226-3.

DeBano, L.F, D.G Neary, and P.F. Ffolliott. 1998. *Fire Effects on Ecosystems*. John Wiley & Sons.

Diamond, J.M., C.A. Call, and N. Devoe. 2012. "Effects of targeted grazing and prescribed burning on community and seed dynamics of a downy brome (*Bromus tectorum*)-dominated landscape." *Invasive Plant Science and Management* 5(2): 259–69. https://doi.org/10.1614/IPSM-D-10-00065.1.

DiTomaso, J.M., M.L. Brooks, E.B. Allen, R. Minnich, P.M. Rice, and G.B. Kyser. 2006. "Control of invasive weeds with prescribed burning." *Weed Technology* 20(2): 535–48. https://doi.org/10.1614/WT-05-086R1.1.

DiTomaso, J.M., K.L. Heise, G.B. Kyser, A.M. Merenlender, and R.J. Keiffer. 2001. "Carefully timed burning can control barb goatgrass." *California Agriculture* 55(6): 47–53. https://doi.org/10.3733/ca.v055n06p47.

Dyer, A.R. 2002. "Burning and grazing management in a California grassland: Effect on bunchgrass seed viability." *Restoration Ecology* 10(1): 107–11. https://doi.org/10.1046/j.1526-100X.2002.10111.x.

Gedalof, Z. 2011. "Climate and spatial patterns of wildfire in North America." In *The Landscape Ecology of Fire*, edited by D. McKenzie, C. Miller, and D.A. Falk, 89–115. Dordrecht: Springer Netherlands. https://doi.org/10.1007/978-94-007-0301-8\_4.

Gedalof, Z., D.L. Peterson, and N.J. Mantua. 2005. "Atmospheric, climatic, and ecological controls on extreme wildfire years in the Northwestern United States." *Ecological Applications* 15(1): 154–174.

Gioria, M., A. Carta, C.C. Baskin, W. Dawson, F. Essl, H. Kreft, J. Pergl, et al. 2021. "Persistent soil seed banks promote naturalisation and invasiveness in flowering plants," edited by M. Rejmanek. *Ecology Letters* 24 (8): 1655–67. https://doi.org/10.1111/ele.13783.

Heady, H.F. 1956. "Changes in a California annual plant community induced by manipulation of natural mulch." *Ecology* 37 (4): 798–812.

Jackson, R.D., and J.W. Bartolome. 2007. "Grazing ecology of California grasslands." *California Grasslands: Ecology and Management*, 197–206.

Jolly, W., and D. Johnson. 2018. "Pyro-Ecophysiology: Shifting the paradigm of live wildland fuel research." *Fire* 1 (1): 8. https://doi.org/10.3390/fire1010008.

Jolly, W.M. 2007. "Sensitivity of a surface fire spread model and associated fire behaviour fuel models to changes in live fuel moisture." *International Journal of Wildland Fire* 16(4): 503. https://doi.org/10.1071/WF06077.

Keeley, J.E., and T.J. Brennan. 2012. "Fire-Driven alien invasion in a fireadapted ecosystem." *Oecologia* 169(4): 1043–52. https://doi.org/10.1007/s00442-012-2253-8.

Kessler, K.C., S.J. Nissen, P.J. Meiman, and K.G. Beck. 2015. "Litter reduction by prescribed burning can extend downy brome control." *Rangeland Ecology & Management* 68(4): 367–74. https://doi.org/10.1016/j.rama.2015.05.006.

Kyser, G.B., M.P. Doran, N.K. McDougald, S.B. Orloff, R.N. Vargas, R.G. Wilson, and J.M. DiTomaso. 2008. "Site characteristics determine the success of prescribed burning for medusahead (*Taeniatherum caput-medusae*) control." *Invasive Plant Science and Management* 1 (4): 376–84. https://doi.org/10.1614/IPSM-08-087.1.

Mayes, M., M. Shapero, K. Brande, K. Caylor, and F.W. Davis. 2023. "Highresolution residual dry matter (RDM) map for a California oak savanna/annual grassland derived from drone multispectral remote sensing imagery and in-situ grass biomass data." *Dryad Data Repository*. https://doi.org/10.25349/D93328.

Melgoza, G., R.S. Nowak, and R.J. Tausch. 1990. "Soil water exploitation after fire: Competition between *Bromus tectorum* (cheatgrass) and two native species." *Oecologia* 83(1): 7–13.

Menke, J.W. 1992. "Grazing and fire management for native perennial grass restoration in California grasslands." *Fremontia* 20(2): 22–25.

Meyer, M.D., and P.M. Schiffman. 1999. "Fire season and mulch reduction in a California grassland: A comparison of restoration strategies." *Madroño* 46(1): 25–37.

Neary, D.G, C.C. Klopatek, L.F. DeBano, and P.F. Ffolliott. 1999. "Fire effects on belowground sustainability: A review and synthesis." *Forest Ecology and Management* 122(1): 51–71. https://doi.org/10.1016/S0378-1127(99)00032-8.

Nolan, M., S. Dewees, and S. Ma Lucero. 2021. "Identifying effective restoration approaches to maximize plant establishment in California grasslands through a meta analysis." *Restoration Ecology* 29(4). https://doi.org/10.1111/rec.13370.

Odion, D.C., and F.W. Davis. 2000. "Fire, soil heating, and the formation of vegetation patterns in chaparral." *Ecological Monographs* 70(1): 149–69. https://doi.org/10.1890/0012-9615(2000)070[0149:FSHATF]2.0.CO;2.

Povak, N.A., P.F. Hessburg, and R.B. Salter. 2018. "Evidence for scaledependent topographic controls on wildfire spread." *Ecosphere* 9(10): e02443. https://doi.org/10.1002/ecs2.2443.

Ratcliff, F., D. Rao, S. Barry, S. Dewees, L. Macaulay, R. Larsen, M. Shapero, R. Peterson, M. Moritz, and L. Forero. 2022. "Cattle grazing reduces fuel and leads to more manageable fire behavior." *California Agriculture* 76(2–3): 60–69. https://doi.org/10.3733/ca.2022a0011.

Rothermel, R.C.; Deeming, Jo.E. 1980. "Measuring and interpreting fire behavior for correlation with fire effects". General Technical Report INT-GTR-93. Ogden, UT: USDA Forest Service, Intermountain Forest and Range Experiment Station. 3 p.

Stechman, J.V. 1983. "Fire hazard reduction practices for annual-type grassland range management." *Rangelands Archives* 5(2): 56–58.

Stromberg, M.R., J.D. Corbin, and C.M. D'Antonio. 2007. *California Grasslands: Ecology and Management*. Univ of California Press.

Sweet, S.B., G.B. Kyser, and J.M. DiTomaso. 2008. "Susceptibility of exotic annual grass seeds to fire." *Invasive Plant Science and Management* 1(2): 158–67. https://doi.org/10.1614/IPSM-07-040.1.

Thompson, K. 2000. "The functional ecology of soil seed banks." In *Seeds: The Ecology of Regeneration in Plant Communities*, edited by M. Fenner, 2nd ed., 215–35. UK: CABI Publishing. https://doi.org/10.1079/9780851994321.0215.

Thomsen, M.A., C.M. D'Antonio, K.B. Suttle, and W.P. Sousa. 2006. "Ecological resistance, seed density and their interactions determine patterns of invasion in a California coastal grassland." *Ecology Letters* 9(2): 160–70. https://doi.org/10.1111/j.1461-0248.2005.00857.x.

Turnbull, L.A., M.J. Crawley, and M. Rees. 2000. "Are plant populations seedlimited? A review of seed sowing experiments." *Oikos* 88(2): 225–238.

Westerling, A.L., A.Gershunov, T.J. Brown, D.R. Cayan, and M.D. Dettinger. 2003. "Climate and wildfire in the Western United States." *Bulletin of the American Meteorological Society* 84(5): 595–604.

Young, J., R. Evans, C. Raguse, J. Larson. 1981. "Germinable seeds and periodicity of germination in annual grasslands." *Hilgardia* 49(2): 1–37.





Your Partners in Habitat Restoration

Unparalleled passion & expertise to make any project thrive.

Contact us today heritagegrowers.com



Great Valley Seed Company 11609 Hereford Road Los Banos, CA 93635 (209)737-4454 doug@greatvalleyseed.com

https://greatvalleyseed.com

Native Seed & Plants, Central California Focus, Farmer-Friendly Pollinators

# CNGA's Bunchgrass Circle

### A Special Thank You to our Bunchgrass Circle Members!

As a nonprofit organization, CNGA depends on the generous support of our Corporate and Associate members. Ads throughout the issue showcase levels of Corporate membership (\$1,000, \$500, \$250). Associate members (\$125) are listed below. Visit **www.cnga.org** for more information on joining at the Corporate or Associate level.

## Corporate Members

Muhlenbergia rigens Delta Bluegrass Company Hedgerow Farms S & S Seeds The Summer Dry Project Stipa pulchra Habitat Restoration Sciences Pacific Coast Seed Westervelt Ecological Services


### Poa secunda

East Bay Regional Park District Ecological Concerns Inc. Friends of Edgewood Natural Preserve Grassroots Erosion Control Great Valley Seed Company Heritage Growers Joni L. Janecki & Associates, Inc. Pacific Restoration Group, Inc. Precision Seeding Sol Ecology, Inc. Solano Resource Conservation District Sonoma County Agricultural Preservation & Open Space District The Wilding Studio WRA, Inc.

### Associate Members

- Buck and Associates Consultants The Calflora Database Carducci Associates City of Davis Friends of Alhambra Creek, Martinez, CA Golden Gate National Parks Conservancy Jim Hanson, Landscape Architect/Land Conservation Irvine Ranch Conservancy
- Lost Emu Farms OC Parks Natural Resources Management Group Orinda Horsemen's Association Putah Creek Council Regional Parks Botanic Garden, East Bay Regional Park District Sacramento Regional County Sanitation District San Luis National Wildlife Refuge
- Complex
- Sequoia Riverlands Trust Sonoma Mountain Institute Sonoma Mountain Ranch Preservation Foundation Tassajara Veterinary Clinic The Watershed Nursery Truax Company, Inc Yolo County Resource Conservation

District



P.O. Box 485 Davis, CA 95617 www.CNGA.org

### **Exciting News!**

The CNGA Symposium will return in 2025. Keep an eye out for additional details and get ready for an enriching experience. NON PROFIT ORG U.S. POSTAGE PAID TUCSON, AZ PERMIT NO. 3341



Front cover: Monarch caterpillar (*Danaus plexippus*). Taken September 8, 2023 at 2022 Co. Rd. "P" Willows CA. *Photo credit: CNGA member Peter Carley* Back cover: Pepperwood Preserve's Three Tree Hill beneath a cloudy October sky (October 2021). *Photo credit: Makayla Freed, Pepperwood Preserve*.

